


#### View from Wesley Circle NW

#### Summer









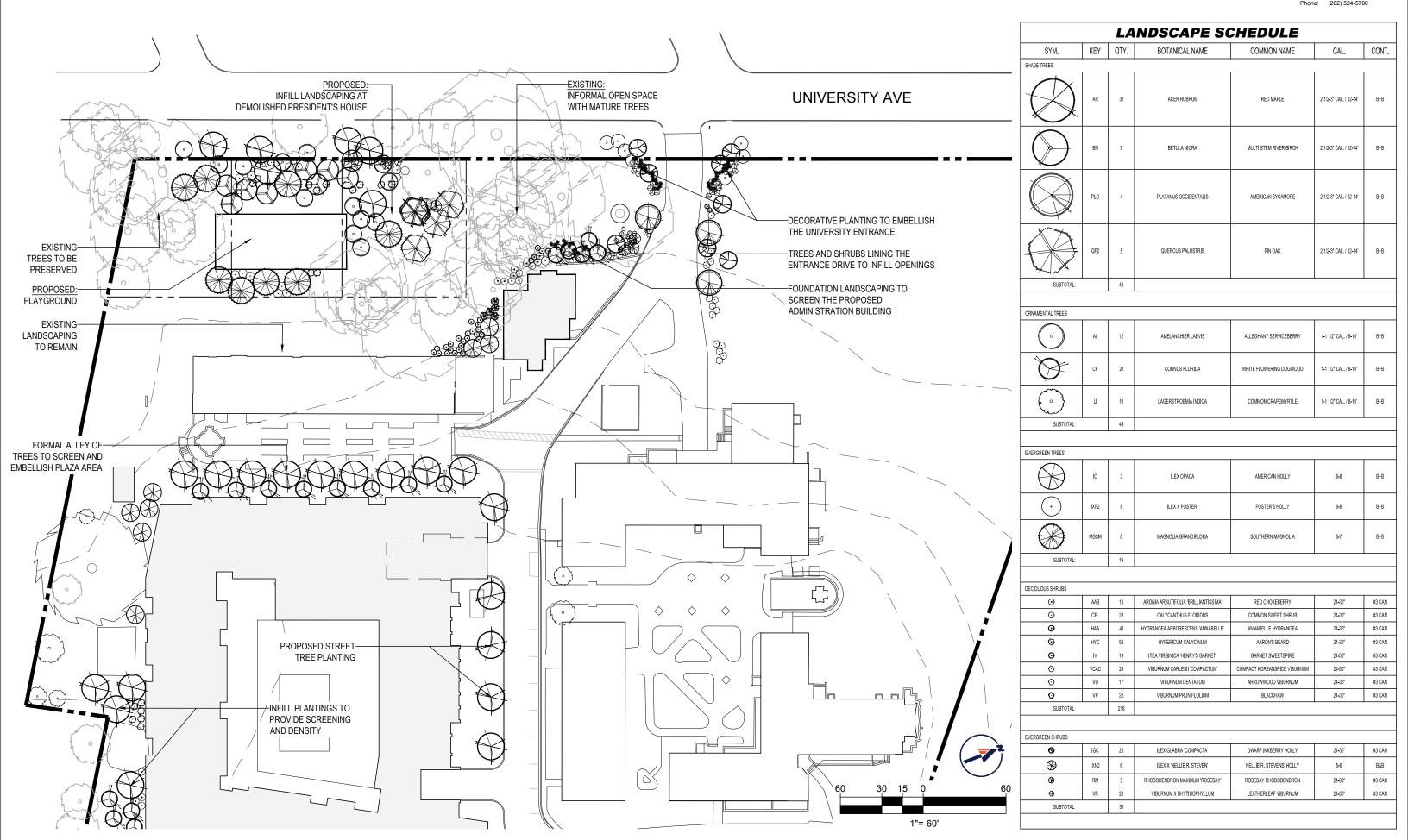




### **EXHIBIT H**

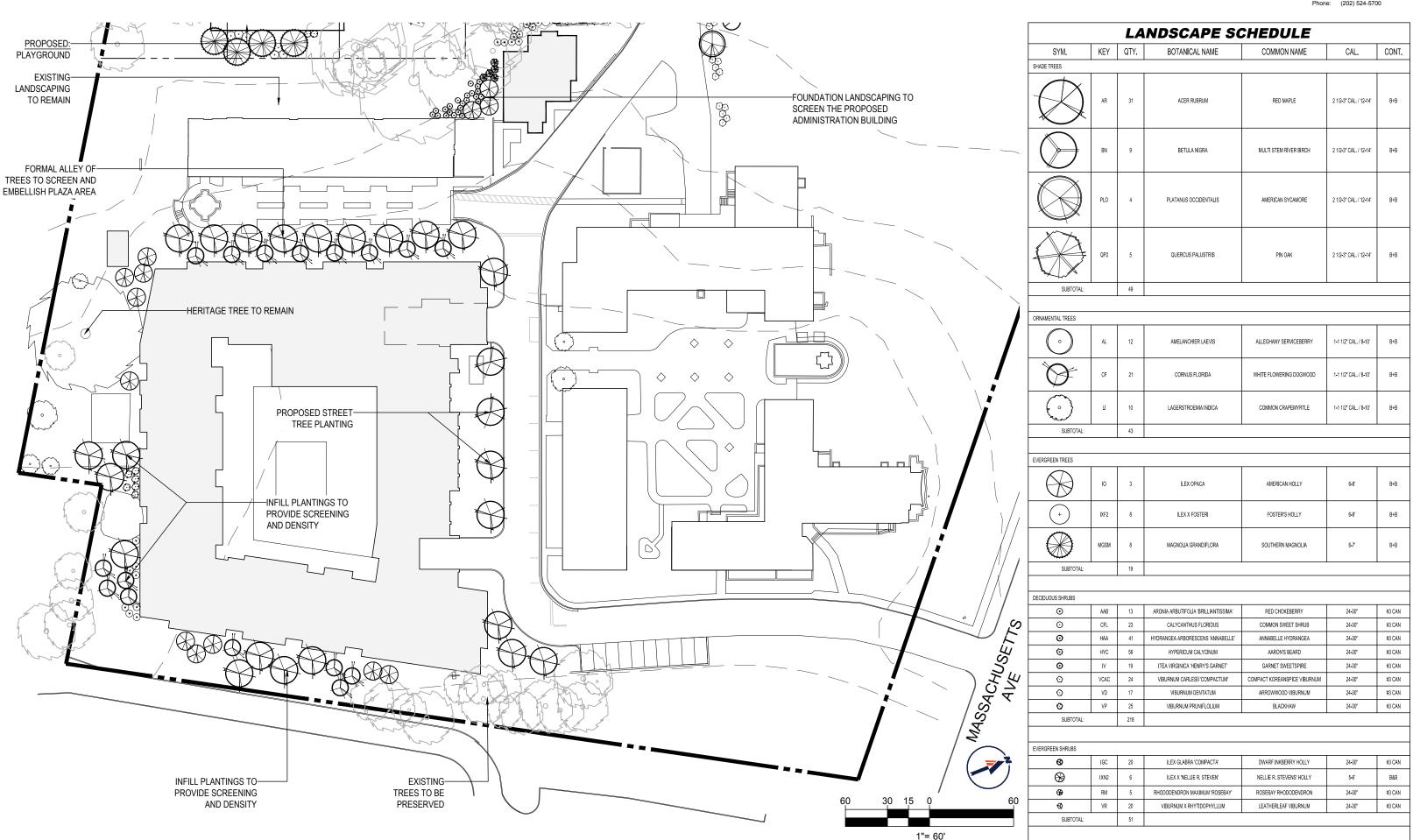
### WESLEY SEMINARY CAMPUS PLAN EXHIBIT H1 - LANDSCAPE PLAN





# WESLEY SEMINARY CAMPUS PLAN EXHIBIT H2 - LANDSCAPE PLAN

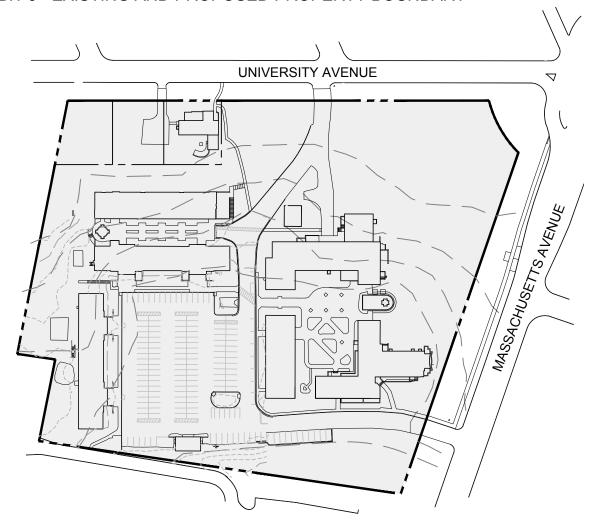




### **EXHIBIT I**

### **EXHIBIT J**

## WESLEY SEMINARY CAMPUS PLAN EXHIBIT J - EXISTING AND PROPOSED PROPERTY BOUNDARY



KEY				
	PROPERTY OWNED BY WESLE			
	CAMPUS BOUNDARY	150	75 37.5 0	150
			1"=150'	

NOTE

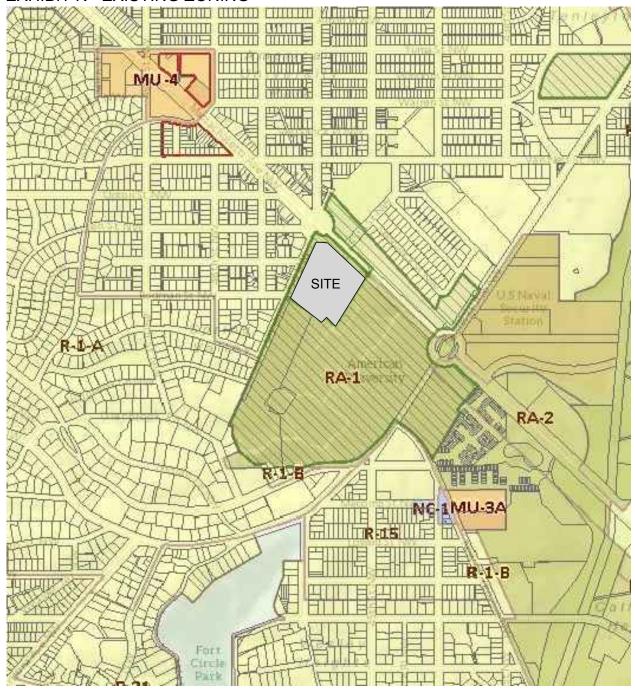
PROPERTY BOUNDARY SHOWN REFLECTS EXISTING AND PROPOSED, AS NO CHANGES ARE INTENDED. SITE AMENITIES ARE SHOWN AS THEY ARE PROPOSED.



### **EXHIBIT K**

#### WESLEY SEMINARY CAMPUS PLAN

**EXHIBIT K - EXISTING ZONING** 



**KEY** 



RESIDENTIAL APARTMENT ZONE



RESIDENTIAL ZONE



**CAMPUS PLANS** 



MIXED-USE ZONE



NEIGHBORHOOD MIXED-USE ZONE



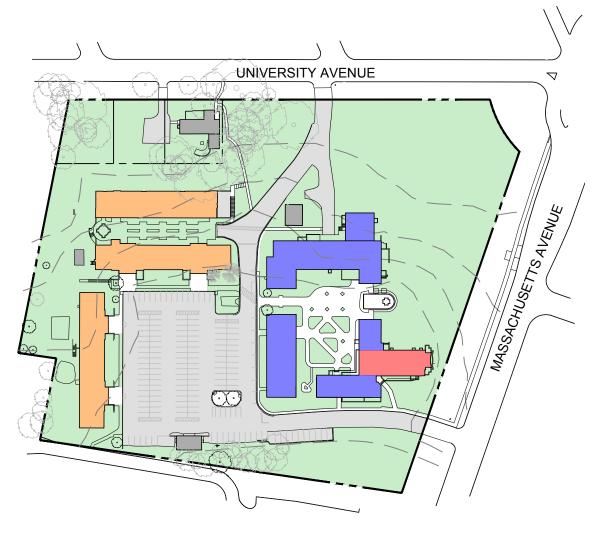
NEIGHBORHOOD MIXED-03E ZON




**PUD** 

### **EXHIBIT L**

## WESLEY SEMINARY CAMPUS PLAN EXHIBIT L - EXISTING LAND USE

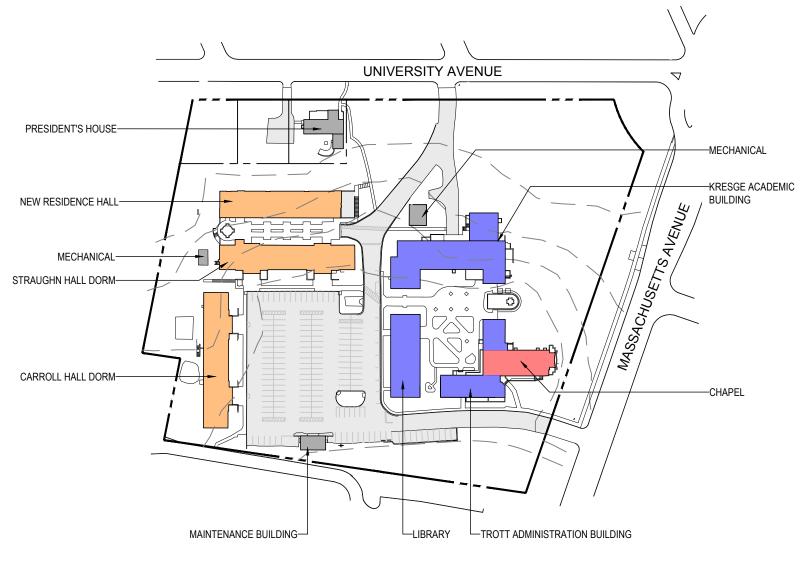





STE. 1250 NORTH
WASHINGTON, DC 20004
Phone: (202) 524-5700

### **EXHIBIT M**

## WESLEY SEMINARY CAMPUS PLAN EXHIBIT M - EXISTING BUILDING USE AND INFRASTRUCTURE

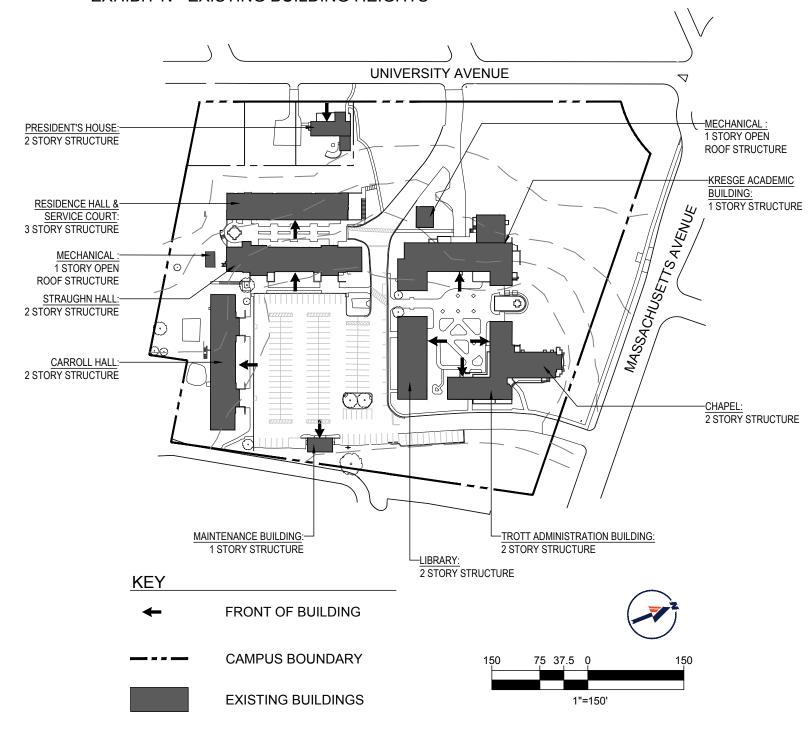






### **EXHIBIT N**

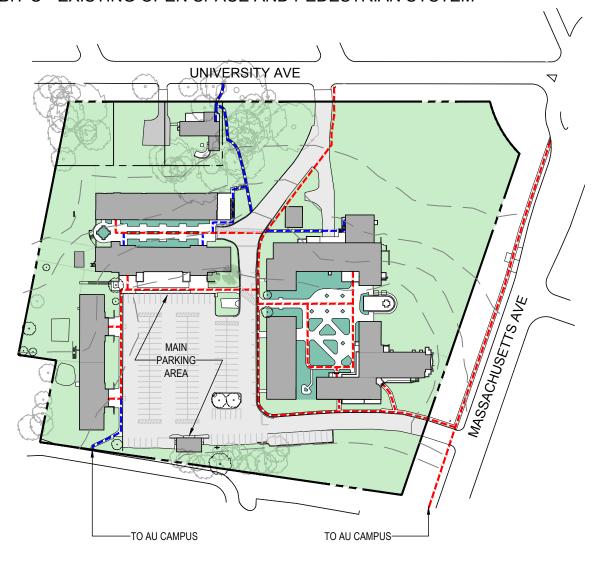
# WESLEY SEMINARY CAMPUS PLAN EXHIBIT N - EXISTING BUILDING HEIGHTS






### **EXHIBIT O**

## WESLEY SEMINARY CAMPUS PLAN EXHIBIT O - EXISTING OPEN SPACE AND PEDESTRIAN SYSTEM

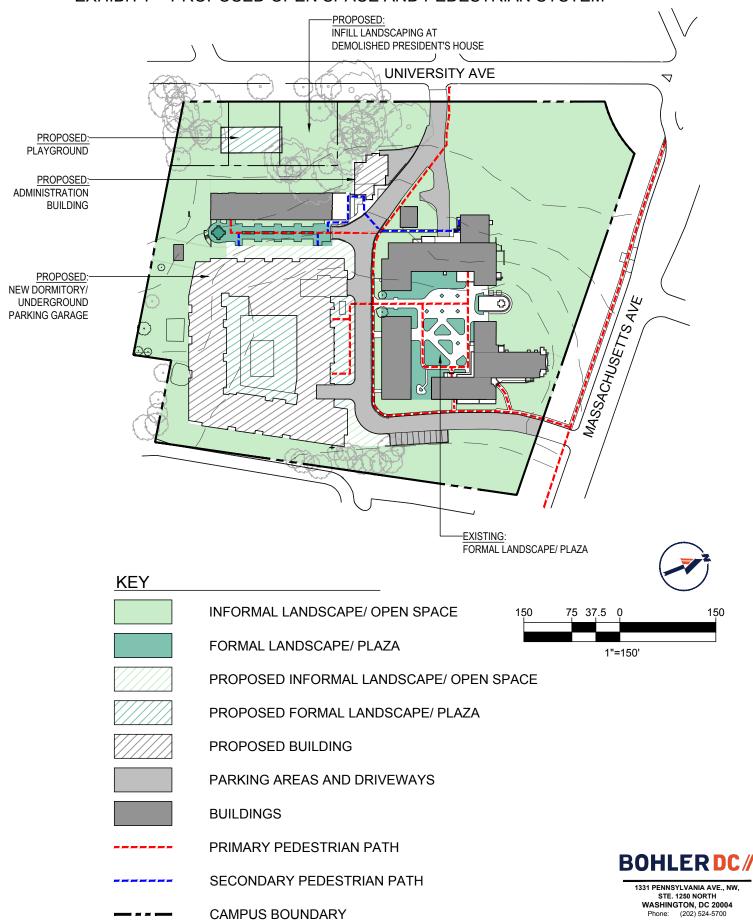






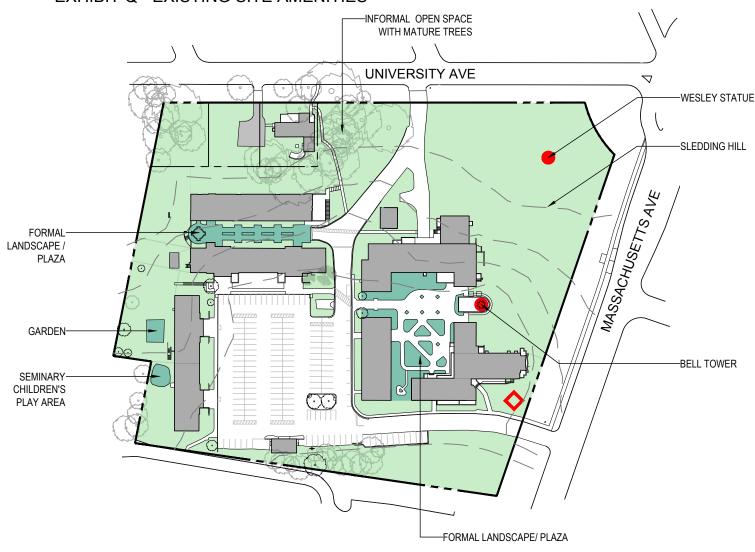
### **EXHIBIT P**


## WESLEY SEMINARY CAMPUS PLAN EXHIBIT P - PROPOSED OPEN SPACE AND PEDESTRIAN SYSTEM



### **EXHIBIT Q**

### WESLEY SEMINARY CAMPUS PLAN EXHIBIT Q - EXISTING SITE AMENITIES

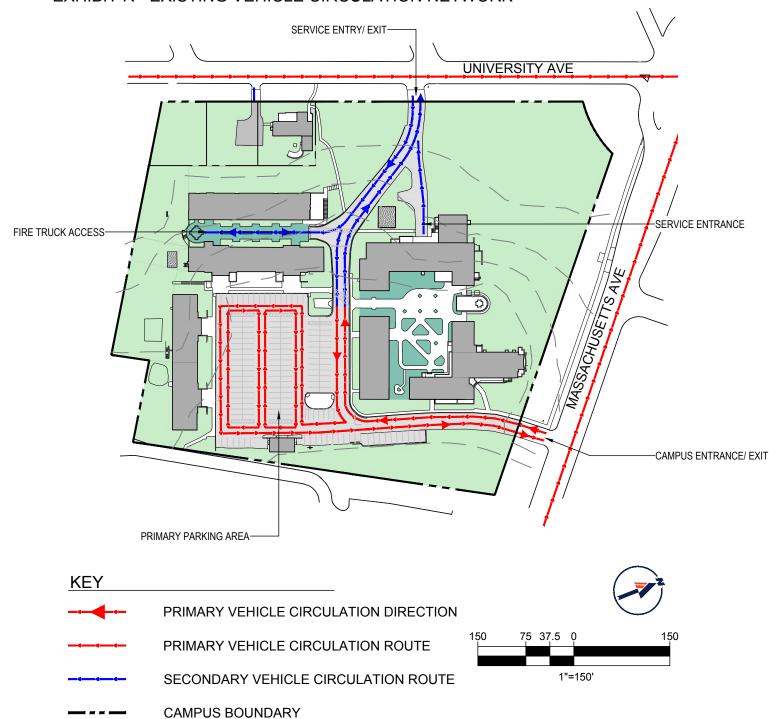






### **EXHIBIT R**

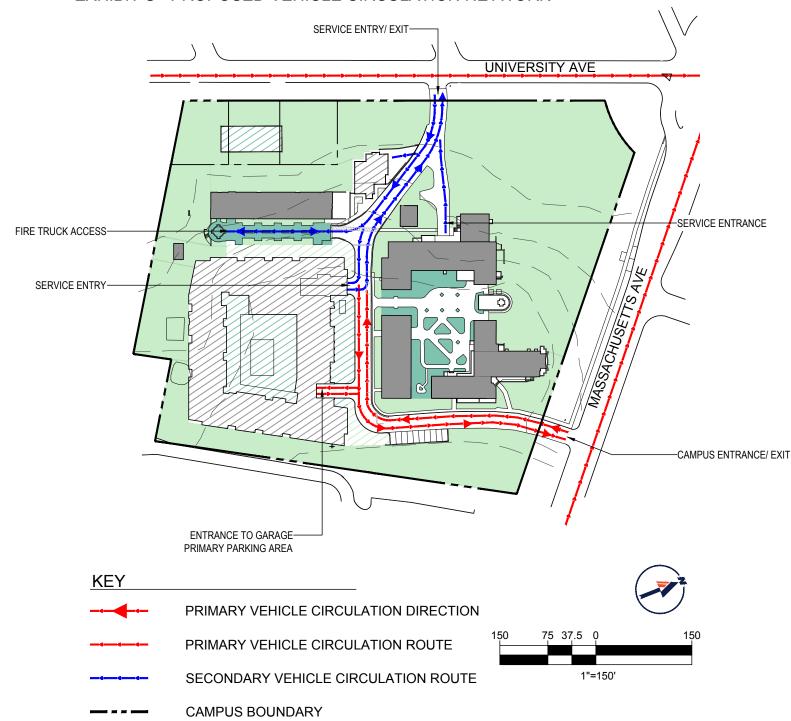
## WESLEY SEMINARY CAMPUS PLAN EXHIBIT R - EXISTING VEHICLE CIRCULATION NETWORK





### **EXHIBIT S**

## WESLEY SEMINARY CAMPUS PLAN EXHIBIT S - PROPOSED VEHICLE CIRCULATION NETWORK





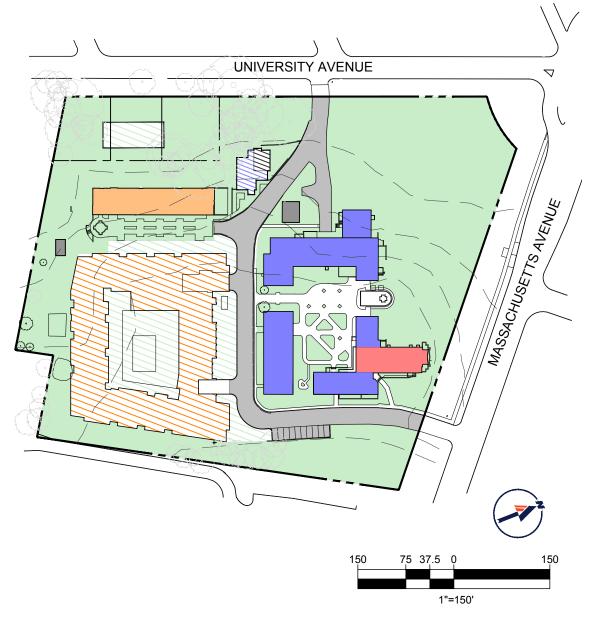
### **EXHIBIT T**

# WESLEY SEMINARY CAMPUS PLAN EXHIBIT T - MAJOR UTILITIES

Utility	Mass Ave.	University Ave.			
Water	36"	12" (North of Rodman Street)			
		8" (South of Rodman Street)			
Sanitary Sewer	15"	12" (North of Rodman Street)			
		10" (South of Rodman Street)			
Storm Sewer	18"/21"	42"			
		15" (South of Sedgwick Street)			
Gas	12"	N/A			
Note: Electric service is provided from Massachusetts Avenue.					

### **EXHIBIT U**

# WESLEY SEMINARY CAMPUS PLAN EXHIBIT U - PROPOSED LAND USE

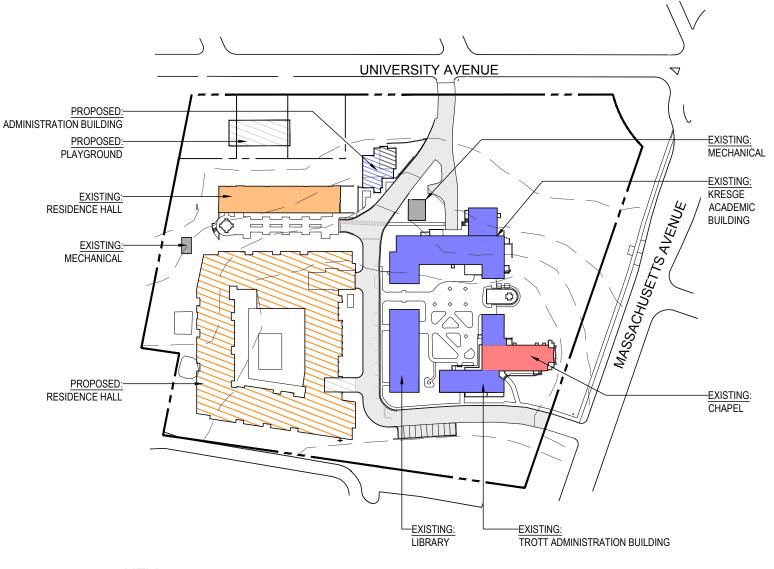



KEY		
	PROPOSED RESIDENTIAL	RESIDENTIAL
	PROPOSED OPEN SPACE	ACADEMIC/ ADMINISTRATIVE
	PROPOSED SUPPORT PARKING/ OPEN AREA	CHAPEL
	PROPOSED SUPPORT STRUCTURE	SUPPORT STRUCTURES
	PROPOSED ACADEMIC/ ADMINISTRATIVE	SUPPORT PARKING/ OPEN AREA
	CAMPUS BOUNDARY	OPEN SPACE
	TREE	



### **EXHIBIT V**

## WESLEY SEMINARY CAMPUS PLAN EXHIBIT V - PROPOSED BUILDING USE AND INFRASTRUCTURE





150